Role of Communities In Community Health Collaborations

APHA Annual Meeting November 5, 2007



Marlene Grossman, M.A. Founder and Former Executive Director Pacoima Beautiful

Copyright 2007, Marlene B. Grossman, mgrosman@pacoimabeautiful.org

Community of Pacoima

Located in Northeast San Fernando Valley in the City of L.A.

Over 100,000 people

6.2 square miles

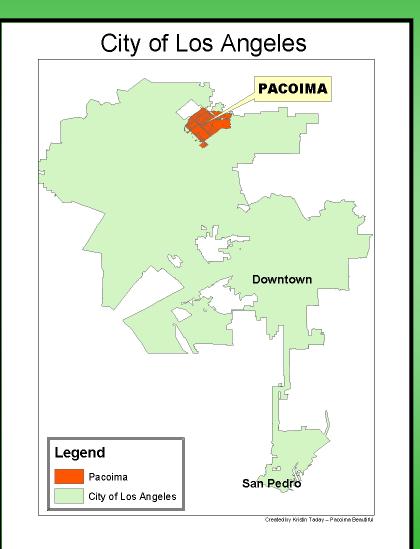
Surrounded by 3 major freeways

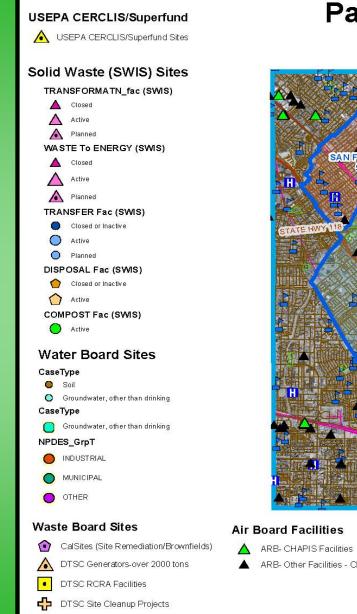
Over 30 Landfills – L.A.'s Largest Bradley Landfill

Private Airport in center of community

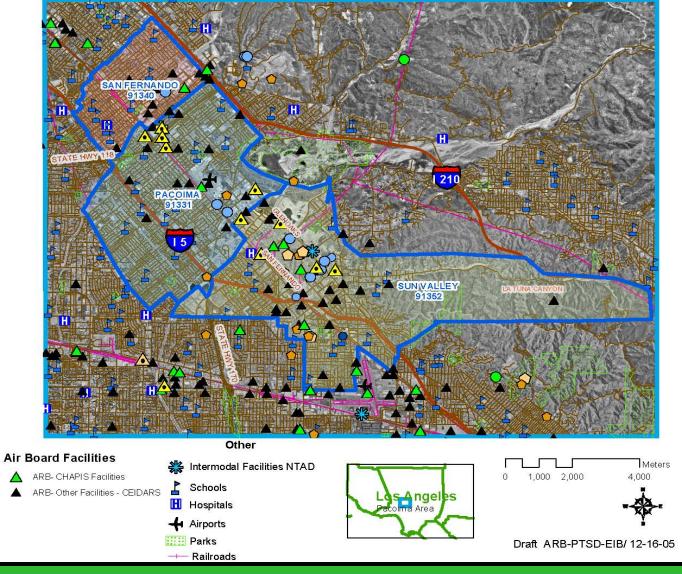
Over 300 Industries

Over 40 liquor stores





Pacoima Area - Air, Water, Waste Sites -- Preliminary Data Assessment --



Copyright 2007, Marlene B. Grossman, mgrosman@pacoimabeautiful.org

Pacoima Beautiful

ENVIRONMENTAL EDUCATION, LEADERSHIP DEVELOPMENT & ADVOCACY

Founded by 5 women from Pacoima as a beautification committee

Evolved into grassroots non-profit organization to serve the community of Pacoima

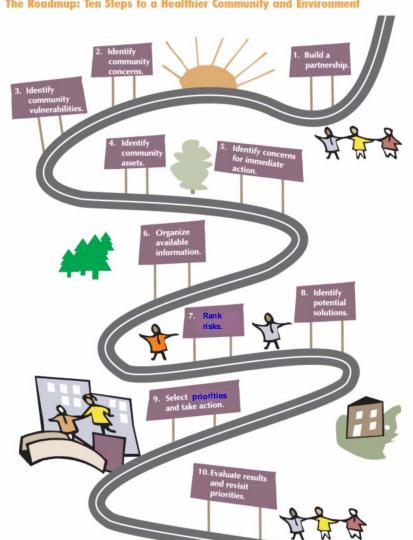
Endowership Radai Marco and Heityht begaigin proof by litedation provide usity/isodanse introduction gasizing capy namely located at ion leadership in order to foster a healthy and safe Community residents have always driven the programs and projects environment

Pacoima Beautiful History of Collaboration

- Collaboration with City of Los Angeles
- Partnerships with university faculty, elected officials, other non profit organizations, regulatory agencies
- Relationship built with EPA in 2004 through Collaborative Problem Solving Grant
- CARE I & II

CARE Roadmap

- **Build a partnership** 1.
- Identify community concerns 2.
- **Identify community** 3. vulnerabilities
- **Identify community assets** 4.
- Identify concerns for 5. immediate action
- **Organize available** 6. information
- 7. **Rank risks**
- Identify potential solutions 8.
- Set priorities and take action 9.
- 10. **Evaluate results and revisit** priorities



The Roadmap: Ten Steps to a Healthier Community and Environment

Pacoima Risk Ranking

- Pre-planning (!): identified who should be there; set expectations of what people should bring, be prepared to decide
- Meeting: Described process, focus on risk only (including uncertainties and vulnerabilities)
- Agreed to 18 issues (expanded list of 16 provided ahead of time)
- Presented data on each of the issues, with large variations in what was known
- Split into pre-assigned tables of 7-8 people, ranked risks (flexible), gathered as a group, achieved overall consensus

High

- Diesel trucks and nonroad equipment
- Whiteman airport
 - Small point sources
- Highway and major arterials

Medium-High

- Super-emitting cars
- Lead
- Second-hand smoke

Medium

- Indoor mold
- Indoor cleaners
- Stormwater
- Waste bulky items
- Landfills

Medium-Low

- Waste hazardous
- Soil UST & brownfields
- Indoor vapor intrusion

Low

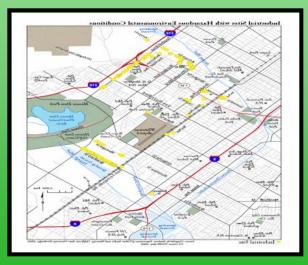
•

- Radon
- Point major other than landfills
- Soil unlined sumps

Collaboration from Community Perspective


- Residents know the issues, have local on the ground understanding of sources and physical impacts
- Partners work with local groups at community level to gather information
- Regulatory agencies provide technical oversight, provide community with expertise and credibility
- Together all partners/collaborators can effect positive change






10 Steps to Working with Communities

- 1. Encounter/Contact
- 2. Communication
- 3. Mutual Understanding
- 4. Respect
- 5. Time Commitment
- 6. Relationship-building
- 7. Learning Technical Information/Tools
- 8. Propose, not impose
- 9. Accountability/Keeping Your Word
- 10. Real People Working with Real People to Solve Real Problems





Thank you!



Marlene Grossman Pacoima Beautiful

11243 Glenoaks Blvd. #1 Pacoima, Ca. 91331 marsplan@aol.com

Copyright 2007, Marlene B. Grossman, mgrosman@pacoimabeautiful.org